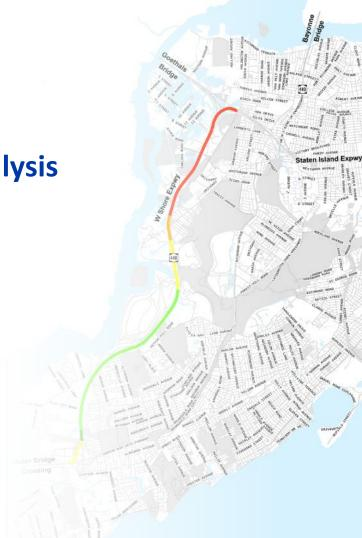


Staten Island West Shore Alternatives Analysis

Public Open House

September 25, 2019







Agenda

- Introductions and Overview
 - Study Team
 - Study Process
- West Shore Transit Needs
- Alternatives Considered
 - Study Goals
 - Long List
- Community Engagement
- Next Steps



INTRODUCTIONS & OVERVIEW



Study Team

MTA NYCT

- Eric Bohn, Project Manager
- David Leyzerovsky, Deputy PM
- Melissa Farley,
 Government/Community Relations

AECOM Team

- Ruby Siegel, Project Manager
- Joe Sperrazza, Deputy PM
- Maura Fitzpatrick, Outreach Coordinator





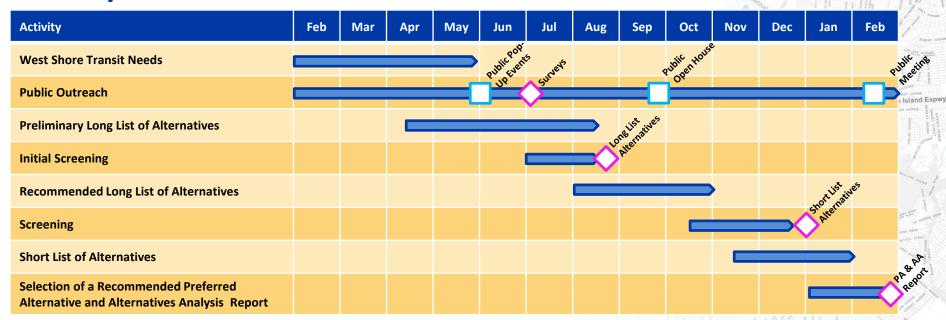
Study Process

- Build on prior studies
- Perform credible and transparent evaluation of alternatives
- Conduct extensive customer surveys to understand transit needs
 - 3,600 bus intercept surveys
 - 700 Employer/University on-line surveys
- Brief West Shore elected officials
- Engage with SIEDC and other stakeholders and interested public
- Recommend near and longer-term Preferred Alternative(s)





Study Status



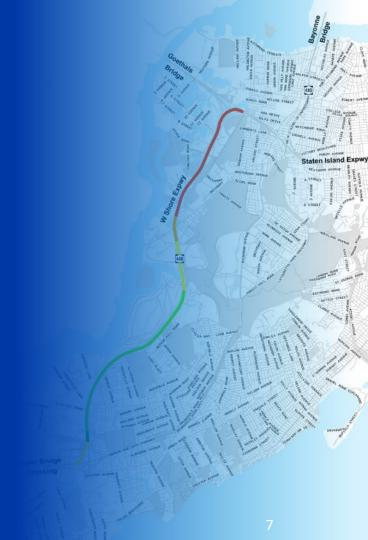
Public Outreach Event





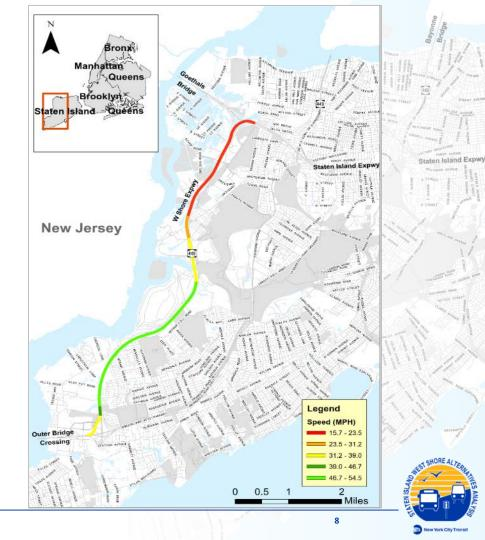
Staten Island West Shore Alternatives Analysis 6

WEST SHORE TRANSIT NEEDS



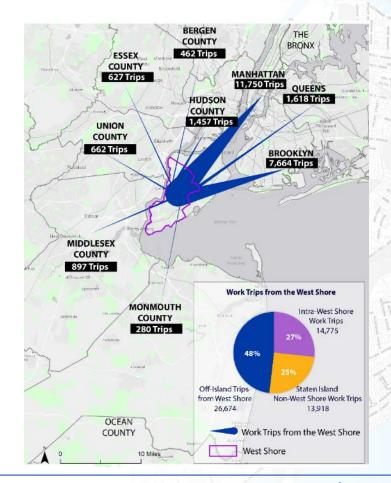
More Efficient and Reliable Commutes for West Shore Residents

- Most West Shore residents commute to work by auto on congested roadways
- Bus commuters similarly travel on congested roadways



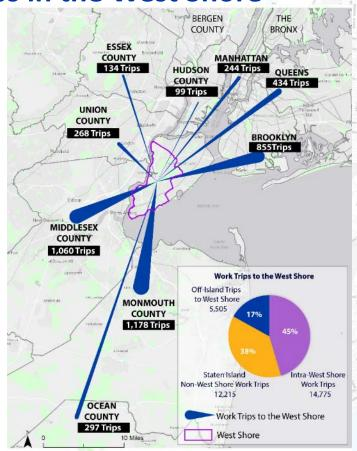
More Efficient and Reliable Commutes for West Shore Residents

- Over half of the work trips are within Staten Island
- Work Trips from West Shore:
 - 27% Intra-West Shore
 - 25% Staten Island Non-West Shore
 - 48% Off-island from West Shore



Better Transit Connections to Jobs in the West Shore

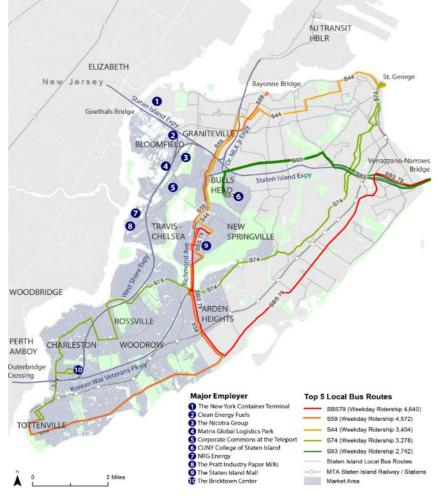
- Limited bus network connectivity to West Shore employment centers for West Shore residents as well as intra-Staten Island or off-island residents
- Work Trips to West Shore:
 - 45% Intra-West Shore
 - 38% Staten Island Non-West Shore
 - 17% Off-island to West Shore





Improve Transit Connections to Support West Shore Employment Growth

- Provide transit options to employment clusters
- Improve east-west connectivity to/within the West Shore

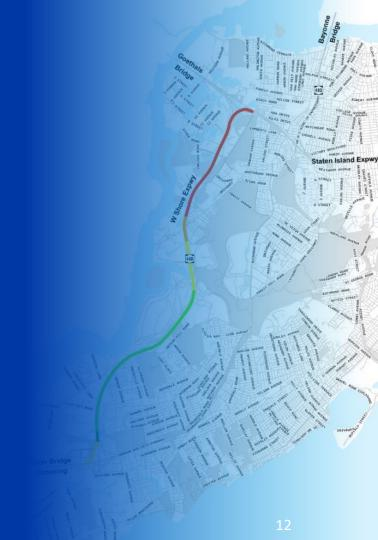




11

Staten Island West Shore Alternatives Analysis

ALTERNATIVES CONSIDERED



Study Goals

Improve transit service for West Shore residents

Support sustainable economic growth

Identify improvements consistent with land use patterns

Provide cost-effective transit service improvements

Support and preserve recreational areas & natural environment



Corridors Considered

- Three north-south Corridors considered, each with multiple options:
 - West Shore Expressway
 - West Shore Expressway + Victory Boulevard
 - Korean War Veterans Parkway + Richmond Ave



Modes Considered

Heavy Rail Transit (HRT)

- High capacity
- Exclusive right-of-way
- Ex: Staten Island Railway

Light Rail Transit (LRT)

- Short trains
- Exclusive or shared rights-of-way
- Ex: Hudson-Bergen Light Rail

Bus Rapid Transit (BRT)

- Dedicated busways
- Intersection priorities
- Ex: CTfastrak

Select Bus Service (SBS)

- NYC-based
- Enforced bus lanes
- Ex: M15 SBS



West Shore Expressway



Option	Description
1.1	8 th Street HBLR (NJ) via Bayonne Bridge to Tottenville
1.2	8 th Street HBLR (NJ) via Bayonne Bridge to Metropark, NJ via Outerbridge Crossing
1.3	Elizabeth, NJ via Goethals Bridge to Tottenville
1.4	Elizabeth, NJ via Goethals Bridge to Metropark, NJ via Outerbridge Crossing
1.5	Manhattan via Verrazzano-Narrows Bridge to Tottenville
1.6	Manhattan via Verrazzano-Narrows Bridge to Metropark, NJ via Outerbridge Crossing
1.7	St. George (connection via North Shore BRT) to Tottenville
1.8	St. George (connection via North Shore BRT) to Metropark, NJ via Outerbridge Crossing





West Shore Expressway + Victory Boulevard



Option	Description
2.1	8 th Street HBLR (NJ) via Bayonne Bridge to Tottenville
2.2	8 th Street HBLR (NJ) via Bayonne Bridge to Metropark, NJ via Outerbridge Crossing
2.3	Manhattan via Verrazzano-Narrows Bridge to Tottenville
2.4	Manhattan via Verrazzano-Narrows Bridge to Metropark, NJ via Outerbridge Crossing





Korean War Veterans Parkway + Richmond Avenue



	6
Option	Description
3.1	8 th Street HBLR (NJ) via Bayonne Bridge to Tottenville
3.2	8 th Street HBLR (NJ) via Bayonne Bridge to Metropark, NJ via Outerbridge Crossing
3.3	Elizabeth, NJ via Goethals Bridge to Tottenville
3.4	Elizabeth, NJ via Goethals Bridge to Metropark, NJ via Outerbridge Crossing
3.5	Manhattan via Verrazzano-Narrows Bridge to Tottenville
3.6	Manhattan via Verrazzano-Narrows Bridge to Metropark, NJ via Outerbridge Crossing





Complementary East-West Connections



- Complements the three Travel Corridors
- Improvements or additions to existing local bus routes
- Sample connections:
 - Travis Avenue
 - Richmond Avenue
 - Arthur Kill Road
 - Arden Avenue





RECOMMENDED LONG LIST OF ALTERNATIVES



Initial Screening Factors

Complexity of Implementation

Does the Preliminary Long List

Alternative include two off-island

crossings?

Availability of Right-of-Way
Is the Preliminary Long List Alternative
limited or constrained by the
availability of right-of-way along the
Travel Corridor?



Mode Screening Factors

- Physical or operating constraints?
- Good fit with connecting services?

 Complementary to existing services?



HRT Staten Island Railway



BRT CTfastrak



LRT Hudson-Bergen Light Rail



SBS M15 SBS



22

Initial Screening Results

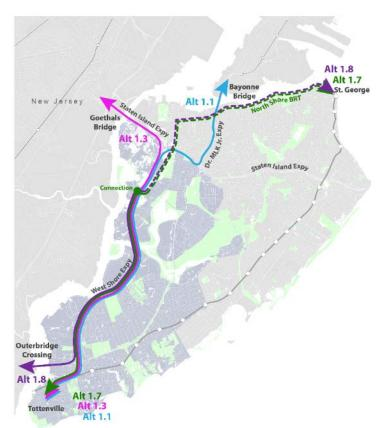
- Right-of-Way Constraints
 - Eliminated West Shore Expressway/Victory Boulevard Corridor
- Complexity of Implementation
 - Eliminated routes with two off-island crossings
- Mode Screening
 - HRT dropped for Richmond Avenue routes
 - HRT and LRT dropped for St. George and Verrazzano-Narrows Bridge routes
 - SBS and BRT dropped for Verrazzano-Narrows Bridge routes



23

Staten Island West Shore Alternatives Analysis

West Shore Expressway Recommended Alternatives

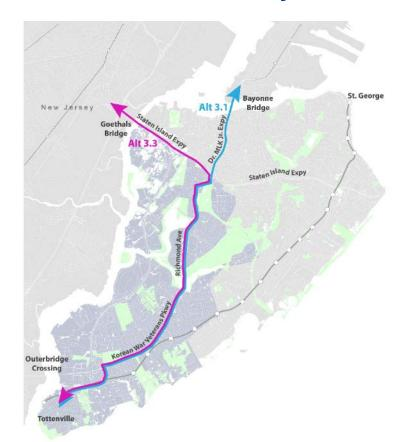


Route	#	HRT	LRT	BRT	SBS
Bayonne Bridge To Tottenville	1.1	√	✓	✓	✓
Goethals Bridge To Tottenville	1.3	✓	✓	√	✓
St. George to Tottenville	1.7			✓	✓
St. George to Outerbridge Crossing	1.8			✓	✓

HRT Heavy Rail TransitLRT Light Rail TransitBRT Bus Rapid TransitSBS Select Bus Service



Korean War Vet Pkwy + Richmond Ave Recommended Alternatives



Route	#	HRT	LRT	BRT	SBS
Bayonne Bridge To Tottenville	3.1		✓	✓	✓
Goethals Bridge To Tottenville	3.3		✓	√	✓

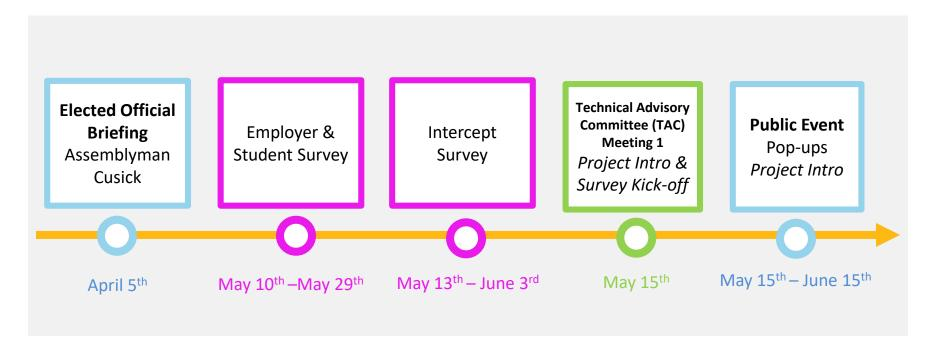
HRT Heavy Rail TransitLRT Light Rail TransitBRT Bus Rapid TransitSBS Select Bus Service



STAKEHOLDER/ COMMUNITY ENGAGEMENT



Initial Outreach Milestones







New York City Transit

NEXT STEPS



Next Steps

October

Long List Evaluation
Short List Screening

- Stakeholder & Elected Official Briefing
- TAC Meeting 3

January



- Stakeholder & Elected Official Briefing
- Community Board Briefing
- Newsletter

February

Preferred Alternative

- Stakeholder & Elected Official Briefing
- TAC Meeting 4
- Newsletter
- Final Public Meeting



Staten Island West Shore Alternatives Analysis

30

QUESTIONS?

